Variation in *Talitrus saltator* strategies as response to environmental change

Lucia Fanini and Felicita Scapini



Dipartimento di Biologia Animale e Genetica, Università degli Studi di Firenze During the day, the "safe place" for *Talitrus saltator* is represented by the wet sand zone, where it can burrow, avoiding both to get dry and to be swashed away by the sea.

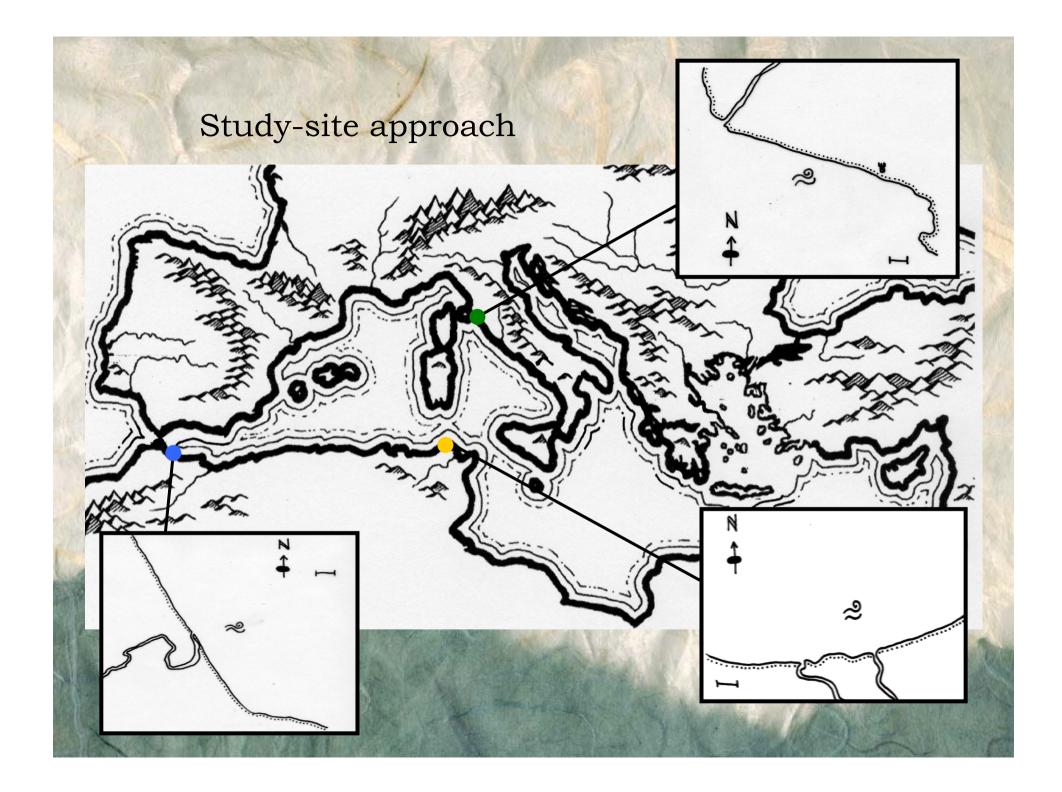
Therefore, orientation capability is needed to recover the safe place, in case of displacement

Cues for orientation: visual, slope, magnetic field

The same cue could be used for multiple mechanisms, e.g. the sun vision could be used for a sun compass or for a simple phototaxis









Material and methods

On field:

A circular arena, placed directly on the beach was used to test the orientation of animals collected *in loco*. Traps at the arena's rim, subtending 5° each, were used to calculate the direction chosen by the animals. The landscape vision was avoided, when needed, by placing a white cardboard 10 cm height all around arena's side.



Air temperature, air humidity, sun visibility and sky cover were recorded at every release of animals.

In the lab:

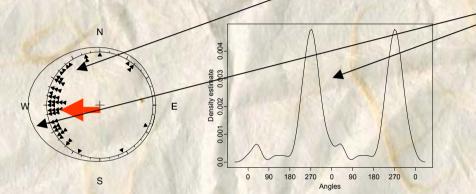


Individual characteristics of the sample were measured: size (as cephalon length), age (as number of 2.antennae tagma) and sex

Material and methods:

statistical analysis

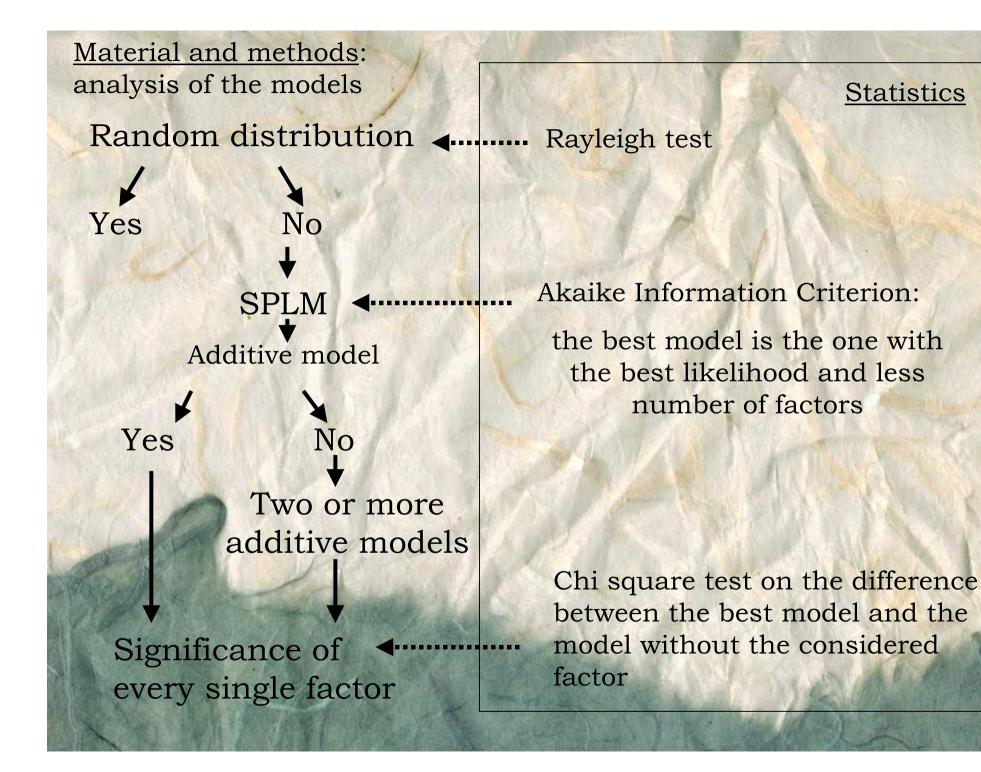
 Dots: individual choices



Curves: density graphs (smoothed with kernel)

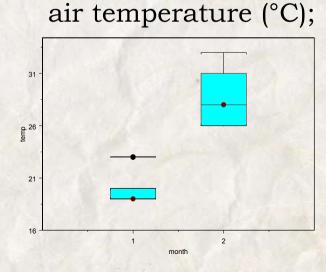
0< r < 1: *precision* around the mean value

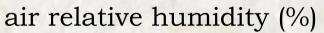
TED (Theoretical Escape Direction) ,perpendicular to the shoreline, included in IC (Batschelet, 1972): <u>directional choice</u>

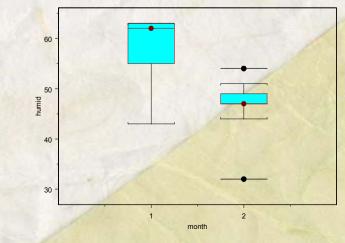


One site, on left bank of Oued Berkoukech Experiments in April and June With and without landscape TED 320° Model: interaction with the factor "month" What kind of information does "month" include?

Abiotic:

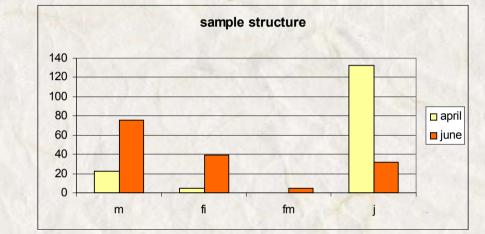






Biotic:

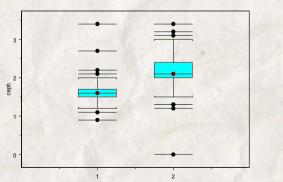
sample structure



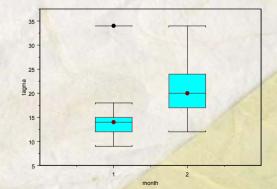
(few Talorchestia brito were found and excluded in the following analysis)

cephalic length (mm);

tagma of second antennae (n)



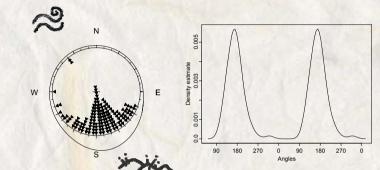
Sandhoppers found <u>on the dune</u>



Sandhoppers found on the shore

April

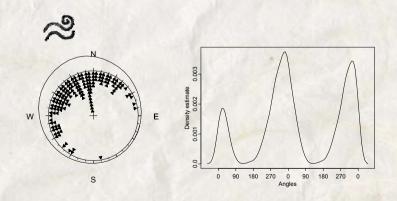
orientation ~ time of the day** + age* + sun azimuth**



Mean 170.1 r 0.8437** N 148 IC 95% ± 5° shorter dune direction included

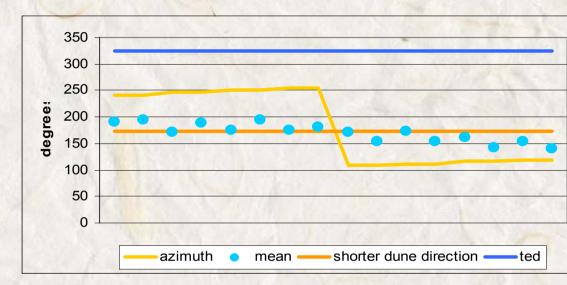
June

orientation ~ landscape vision** + age + temperature* + sky cover*



Mean 329.1 r 0.6709** N 152 IC 95% ± 9° TED included

Means of the single groups released





TED

June

April

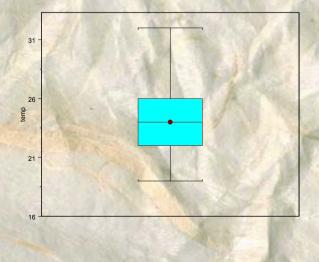


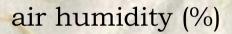
shorter dune direction, perpendicular to dune inclination

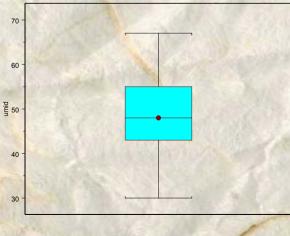
Oued Laou

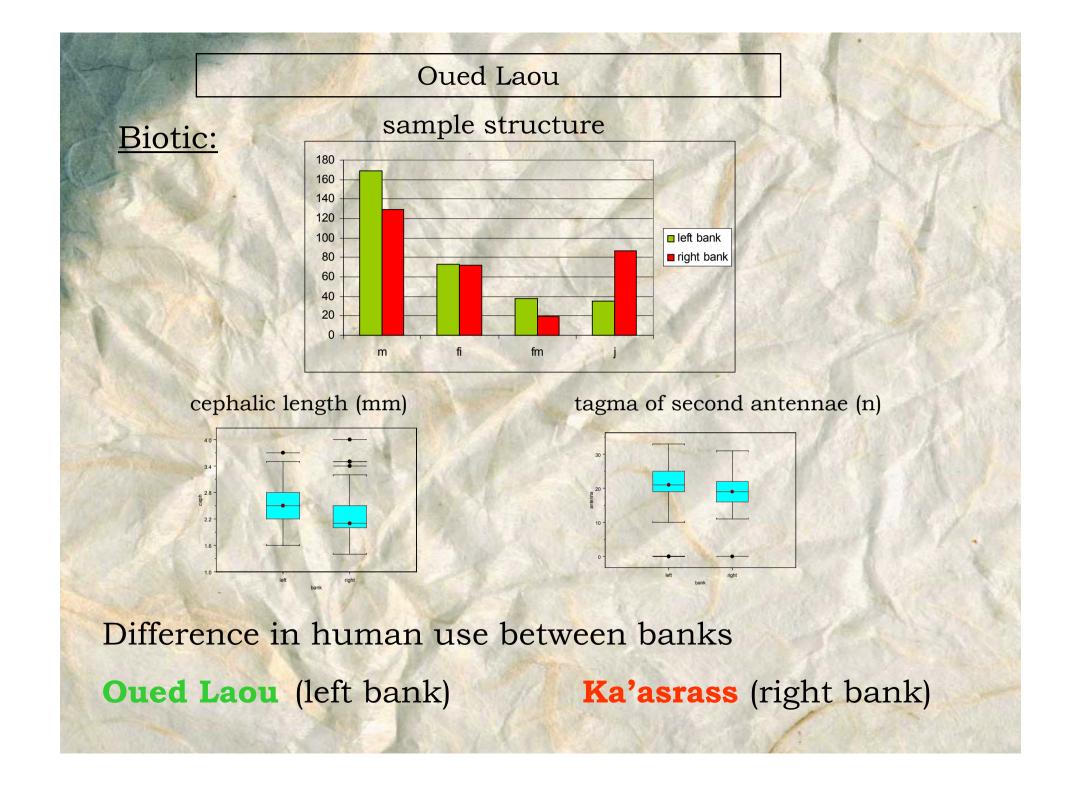
Two sites: left and right bank of the Oued Laou (2 km far each other) TED 60° experiments with and without landscape Model: **interaction** with factor "oued bank" What kind of information includes "oued bank"? <u>Abiotic:</u>

air temperature (°C);





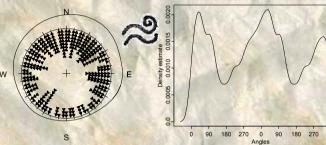




Oued Laou

left bank

Orientation ~ ampm* + age** + sex* + temperature* + humidity* + sky cover* + sun visibility**

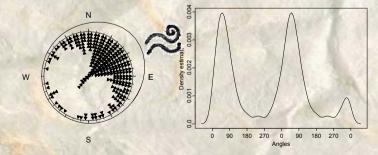


Mean 14.21 r 0.2313* N 314 IC 95% ± 27° TED not included

right bank

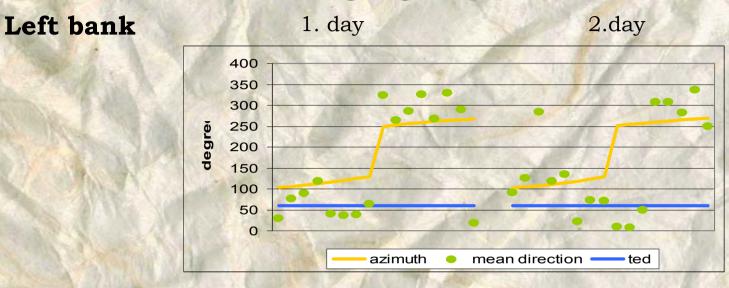
Orientation ~ day** + solar time** + age* + sun visibility**

Mean 51.75 r 0.6275** N 306 IC 95% ± 9° TED included

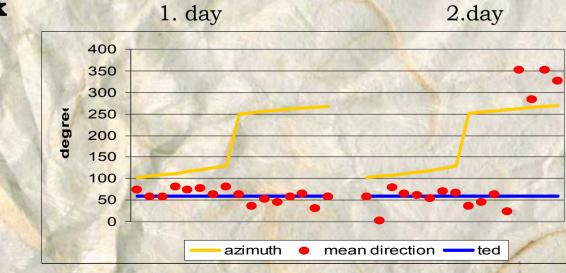


Oued Laou

Means of the single groups released



Right bank



Four sites, subjected to different shoreline dynamics seasonal replicates. Experiments without landscape only

River mouth

 3000
 4000

 TED 200°
 TED 205°

5000 TED 213° 6000 TED 220°

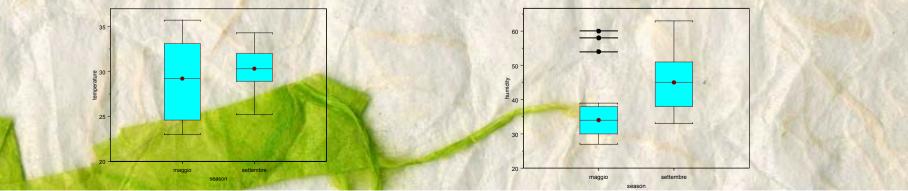
Model: no interactions between factors

Best model

Orientation ~ season** + sun** + ampm** + trampling** + distance from river mouth** + air humidity + sex

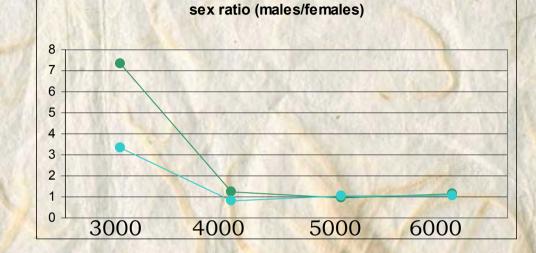
seasonal variations:

air temperature (°C) air relative humidity (%)



Seasonal differences of the sample

juveniles were few and not considered in the experiment



Autumn

Different seasonal
trampling3000
highThe estimated trampling was
divided in level low-medium-
high5000
6000medium6000low

Spring low low medium

low

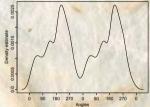
Orientation ~ season** + sun** + ampm** + trampling** + distance from river mouth** + air humidity + sex

3,000

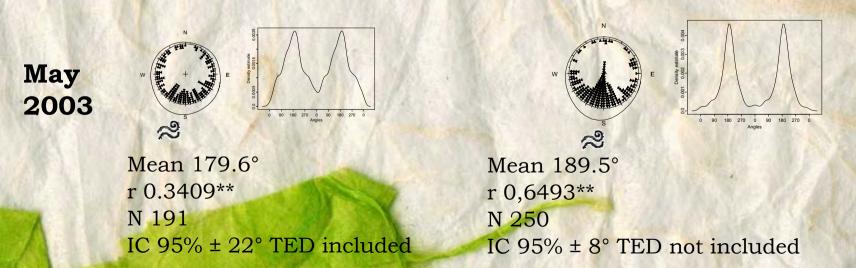


Nean 198.5° r 0.3549** N 82 IC 95% \pm 22° TED included 4,000 N V V V V V

 \approx



Mean 201.1° r 0,3208** N 163 IC 95% ± 24° TED included



Orientation ~ season** + sun** + ampm** + trampling** + distance from river mouth** + air humidity + sex

5,000 6,000 Sept 2002 Q. Mean 247.1° Mean 179.6° r 0.3862** r 0.6974** N 166 N 166 IC 95% ± 19° TED not included; azimuth pm included IC 95% ± 10° TED not included May 2003 180 270 0 90 180 270 Angles Mean 179.6° Mean 192.8° r 0.6464** r 0.4784** N 231 N 245 IC 95% ± 8° TED not included IC 95% ± 13° TED not included

conclusions

The use of sun vision could be different, depending of the stability of environmental conditions:

•The sun compass mechanism is used in cases of environmental stability, when the population can fix in its behaviour the directions towards safety, being sure that they will not change through time.

Sun compass use can also be combined with environmental experience, to face sudden but temporary disturbances.

•The phototaxis is mainly used in cases of environmental instability, co-occurring with less precision, because it is more plastic than the sun compass and often related with fringe populations or explorative behaviour.

<u>conclusions</u>

Landscape vision is also a cue for orientation, but with a minor weight in the choice of the escape direction.

Differences in behaviour regarding sex and age of the individuals were also observed.

Such differences are related with the precision of the direction, not with the direction chosen.

acknowledgements

MECO and MEDCORE projects

Claudia Rossano, Lorenzo Chelazzi, Isabella Colombini, Mario Fallaci, Elena Gagnarli, Piero Lombardo, Serena Benedetti, Abdellatif Chaouti, Said Benhissoune, Michele De Silva, Gabriele Ciampi, Mohamed El Gtari, Mohamed El Aloui, João Neto, Ivan Viegas, Adnen Ghlala



Thank you for your attention